CLECO POWER LLC DOLET HILLS POWER STATION





SEISMIC IMPACT ZONES ASSESSMENT

ASH BASIN No. 2

Prepared By:

Providence Engineering and Environmental Group LLC 1201 Main Street Baton Rouge, Louisiana 70802

(225) 766-7400

www.providenceeng.com

Project Number 002-212

TABLE OF CONTENTS

Section		<u>Page</u>
1.0	INTRODUCTION	1
2.0	SEISMIC IMPACT ZONES ASSESSMENT	1
3.0	CONCLUSION	1

LIST OF FIGURES

<u>Figure</u>

- 1 Site Location Map
- 2 Site Map

LIST OF APPENDICES

<u>Appendix</u>

A P.E. Certification

1.0 INTRODUCTION

Providence was contracted by Cleco Power LLC (Cleco) to conduct a seismic impact zones assessment of Ash Basin No. 2 at Cleco's Dolet Hills Power Station. Recent Coal Combustion Residual (CCR) regulations at 40 CFR 257.63 established requirements for owners and operators to conduct a seismic impact zones assessment by a qualified professional engineer.

40 CFR 257.63 (a) states:

New CCR landfills, existing and new CCR surface impoundments, and all lateral expansions of CCR units must not be located in seismic impact zones unless the owner or operator demonstrates by the dates specified in paragraph (c) of this section that all structural components including liners, leachate collection and removal systems, and surface water control systems, are designed to resist the maximum horizontal acceleration in lithified earth material for the site."

The Cleco Dolet Hills Power Station is located approximately 8 miles southeast of Mansfield, DeSoto Parish, LA. A site location map showing the Dolet Hills Power Station is included as **Figure 1**.

This seismic impact zones assessment pertains to Ash Basin No. 2 surface impoundment utilized for the Unit 1 coal-fired generation unit. A site map for Ash Basin No. 2 is included as **Figure 2**. For an existing CCR surface impoundment, the seismic impact zones assessment must be completed no later than October 17, 2018.

2.0 SEISMIC IMPACT ZONES ASSESSMENT

40 CFR 257.53 states that a seismic impact zone is defined as an area having 2% or greater probability that the maximum expected horizontal acceleration, expressed as a percentage of the earth's gravitational pull (g), will exceed 0.10 g in 50 years. The 2% probability seismic map created on the USGS website, Earthquake Hazards Program, Information By Region - Louisiana, (https://earthquake.usgs.gov/earthquakes/byregion/louisiana-haz.php) indicates between 4% g (0.04 g) and 8% g (0.08 g) for the facility, which is below the specified 0.10 g noted in the regulation.

3.0 CONCLUSION

Based on the results from the seismic impact zones assessment for Ash Basin No. 2, Providence concludes that the surface impoundment is not located in a seismic impact zone that will exceed 0.10 g in 50 years. Ash Basin No. 2 meets the requirements at 257.63 of the CCR regulations. **Appendix A** contains a P.E. Certification that attests to this assessment.

FIGURE 1

SITE LOCATION MAP

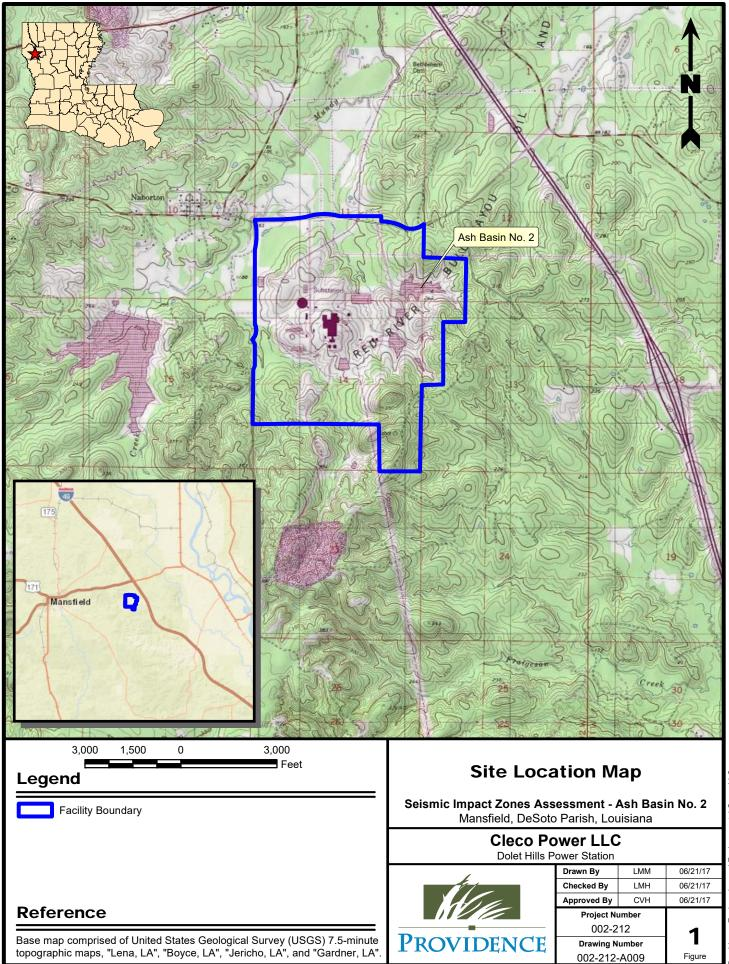
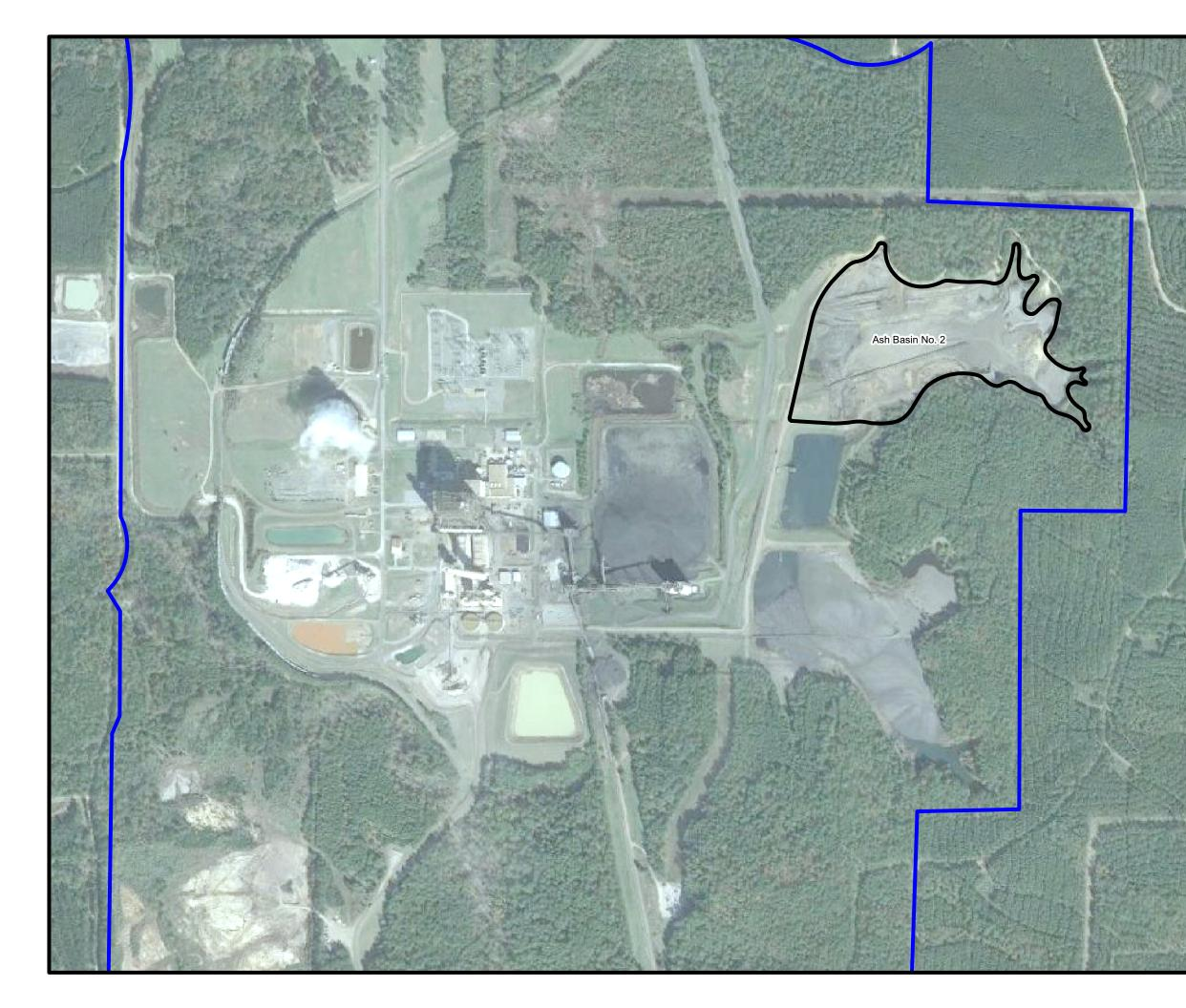
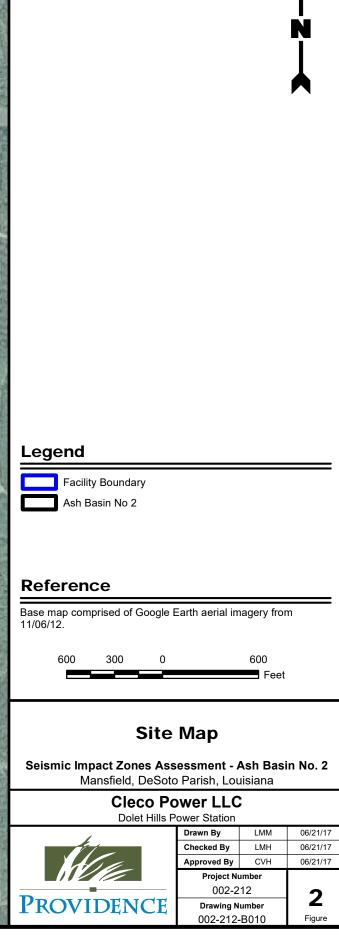


FIGURE 2

SITE MAP





ovidence Engineering and Environmental Group LLC

APPENDIX A

P.E. CERTIFICATION

CLECO DOLET HILLS POWER STATION ASH BASIN NO. 2 CCR SEISMIC IMPACT ZONES ASSESSMENT

PROFESSIONAL ENGINEER CERTIFICATION

I hereby certify that I have performed a seismic impact zones assessment for Cleco's Dolet Hills Power Station Ash Basin No. 2 in accordance with the 40 CFR 257.63 CCR requirements. Based on the results from the seismic impact zones assessment for Ash Basin No. 2, Providence concludes that the surface impoundment is not located in a seismic impact zone that will exceed 0.10 g in 50 years. Ash Basin No. 2 meets the requirements at 257.63 of the CCR regulations.

James C. Van Hoof		
Name		OF LOUI
24630	LA	WHITE OF LOUISHIE
Registration No.	State	JAMES C. VAN HOOF
James C. Van Horf, P.E.		JAMES C. VAN HOOF REG. No. 24630 REGISTERED PROFESSIONAL ENGINEER
Signature		
9/24/2018		
Date		(Seal)